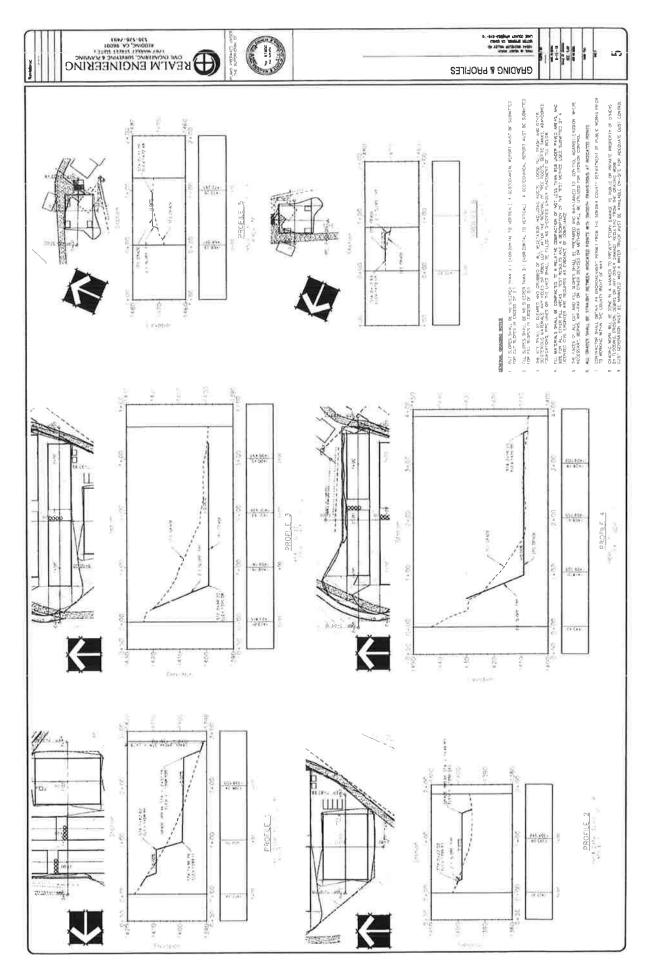
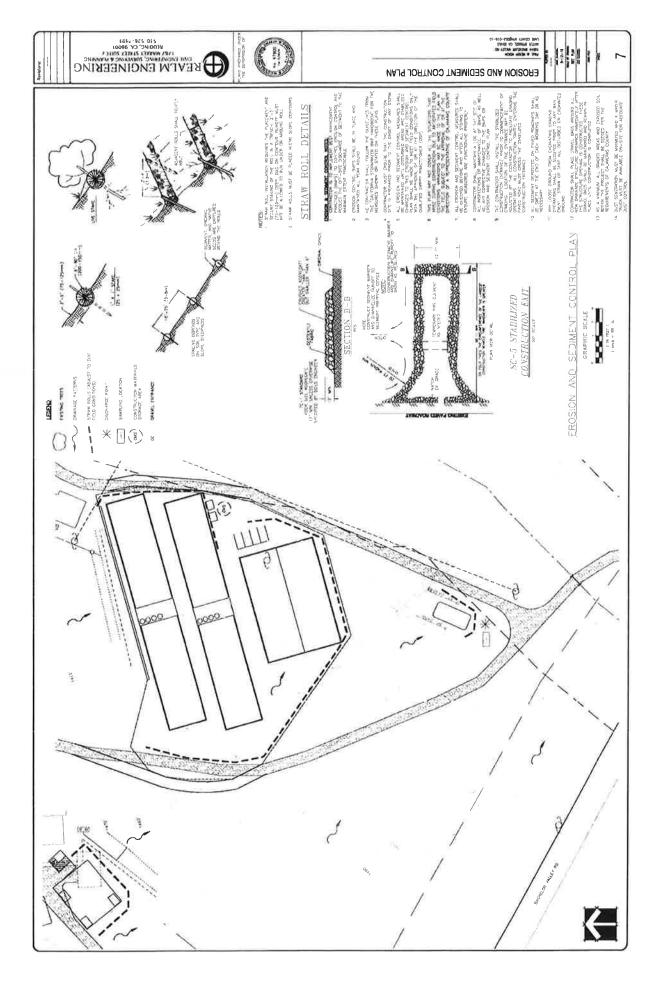
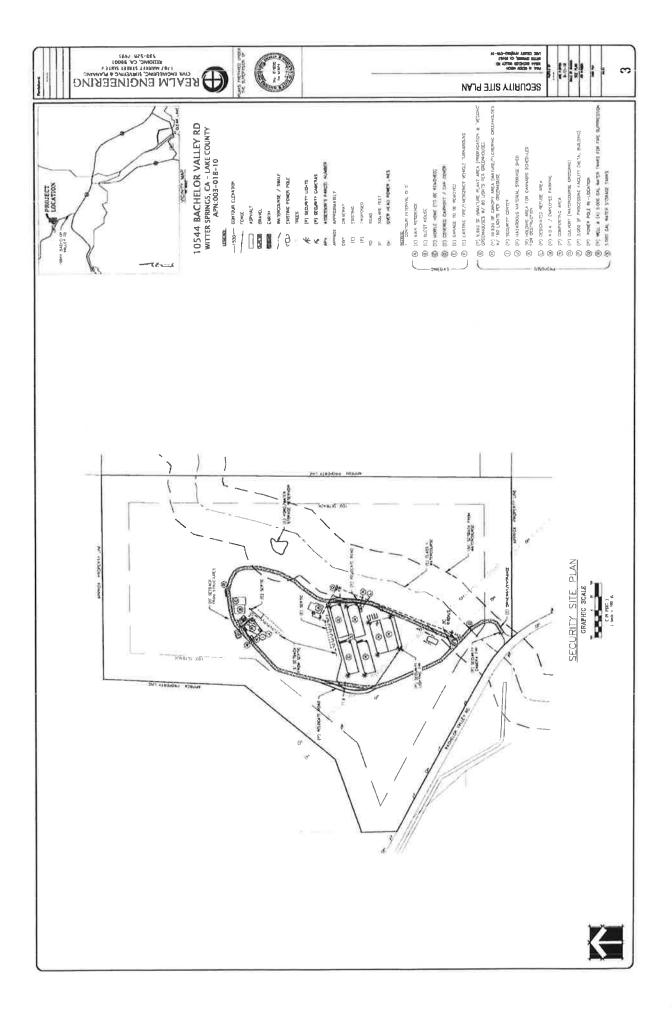


Exhibit F

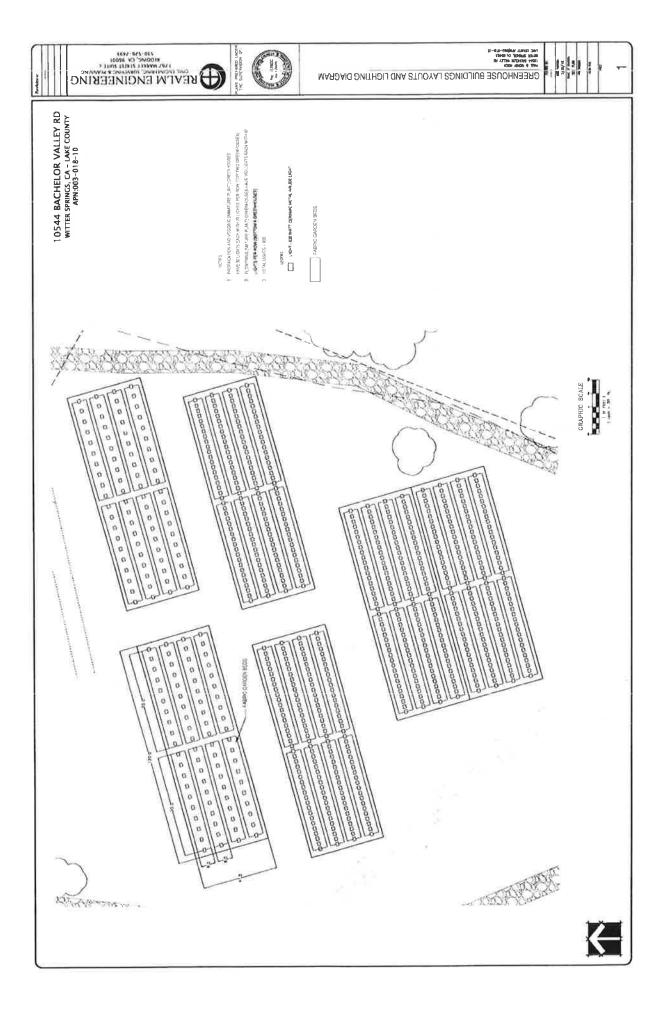


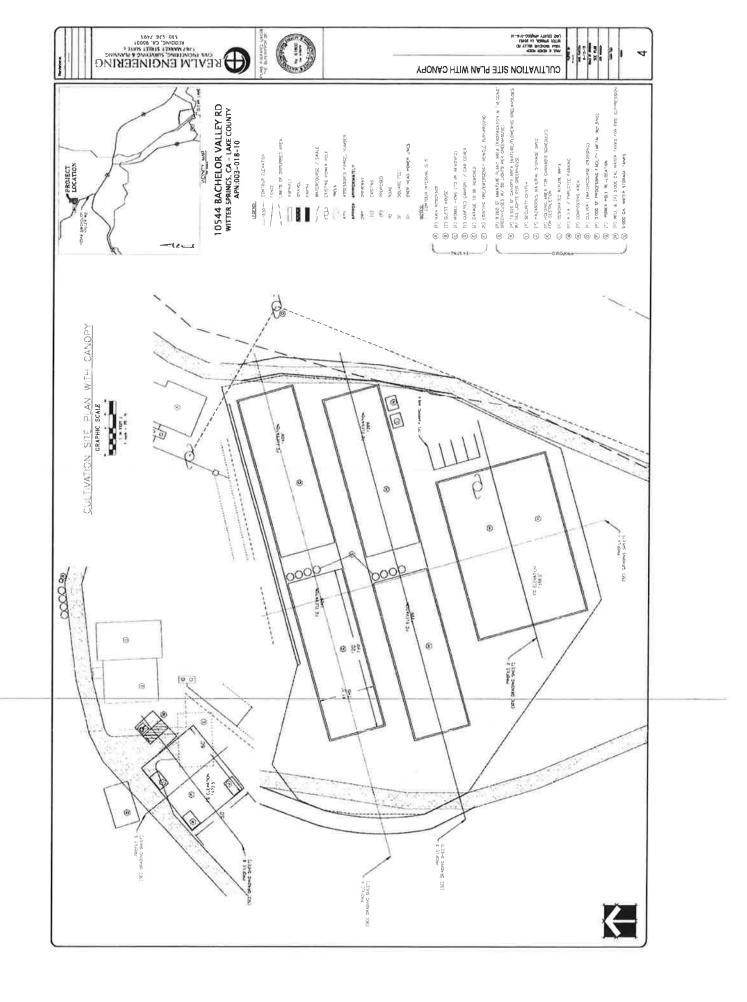


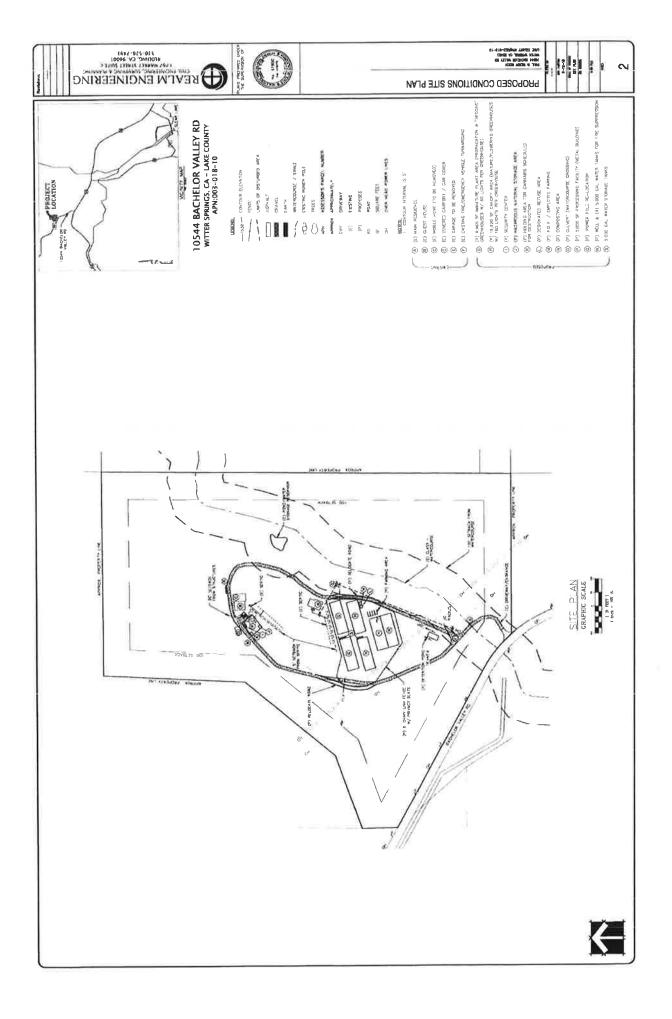


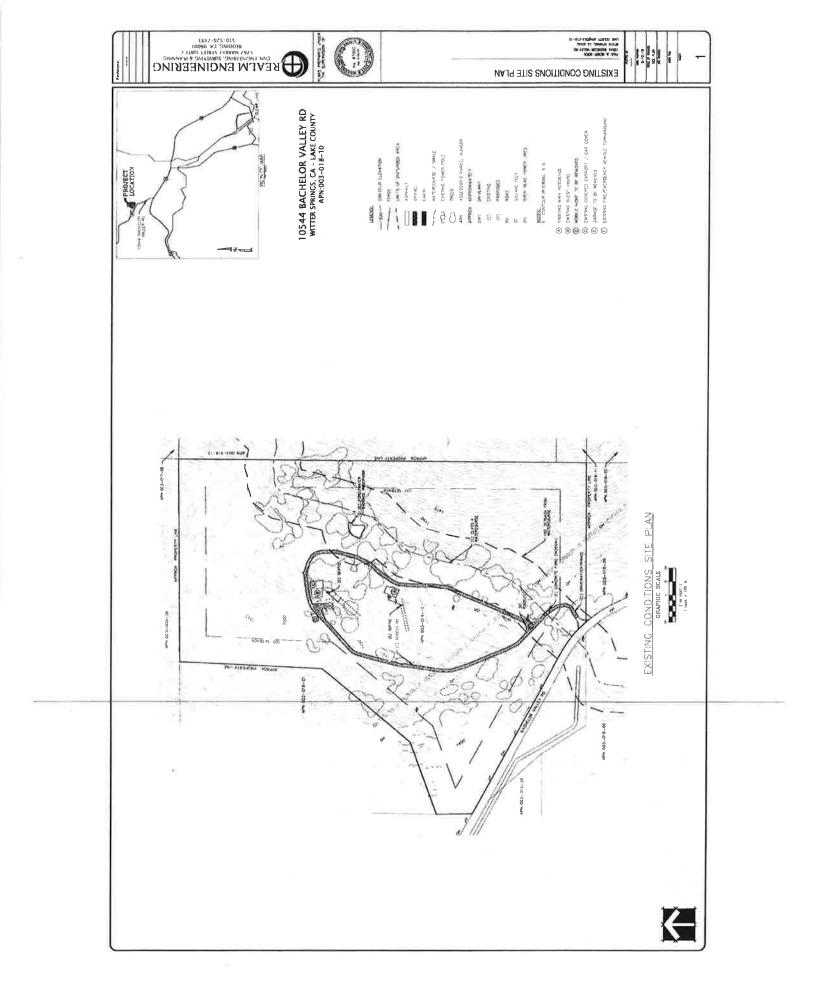
lding Layout s)	Secure Cannabis Waste Storage Area	Packaging and Processed Cannabis Storage Area	Premises Boundary
posed Processing Facility Building Layout (3,000 ft <sup>2</sup> Metal Building)		Processing Area	60 feet
Propose	Employee Break Room	Harvested Cannabis Storage Area	
	Restroom	Har S	

50 feet











Lake County APN 003-018-10

AD , springs

Bachelor Valley Road, Witter

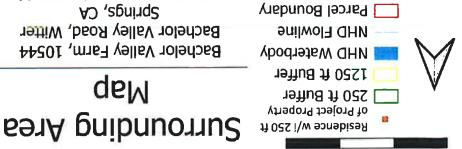
Bachelor Valley Farm, 10544

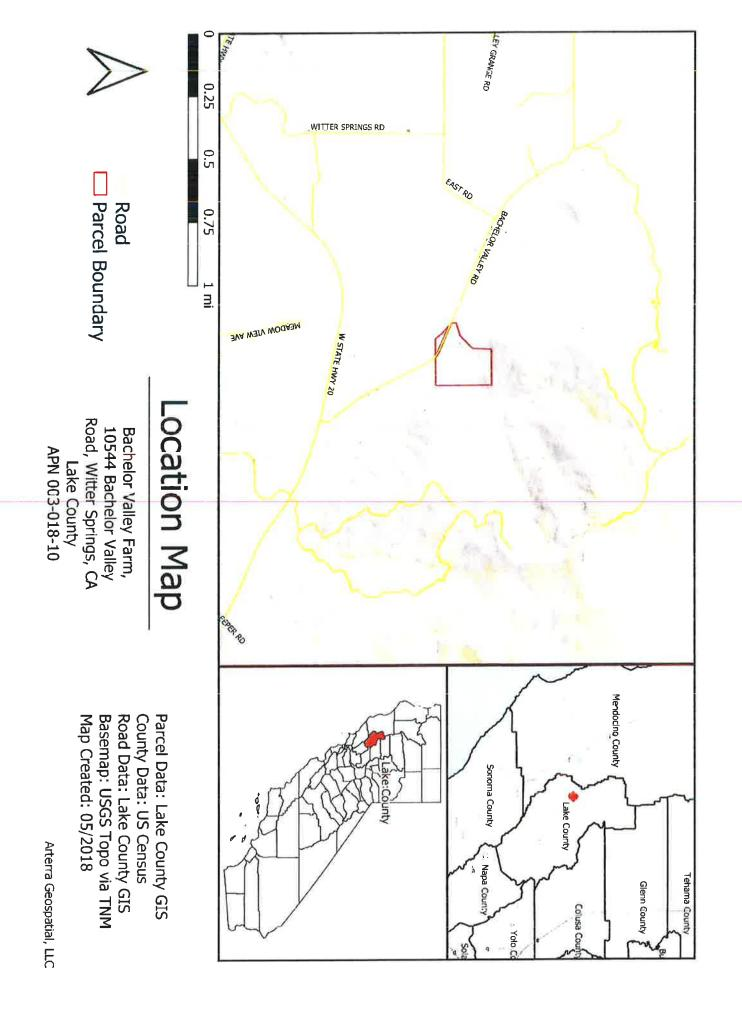
qeM

Map Created: 05/2018 MNT 6iv 2D2U :Y19p6mI 9IAN MNT 6W 202U :6160 QHN Parcel Data: Lake County GIS

.leoned to youth facilities within 1250 ft rehabilitation, child care, or No school, park, church,

Arterra Geospatial, LLC





## <u>"ВАСНЕГОЯ VALLEY FARM"</u> <u>VIVIAN SMITH</u> <u>PROPERTY MANAGEMENT PLAN</u>



Project Location 10544 Bachelor Valley Road Witter Springs, CA 95493

Lake County APN 003-018-10

Attachment 5

